Remote Sensing 101

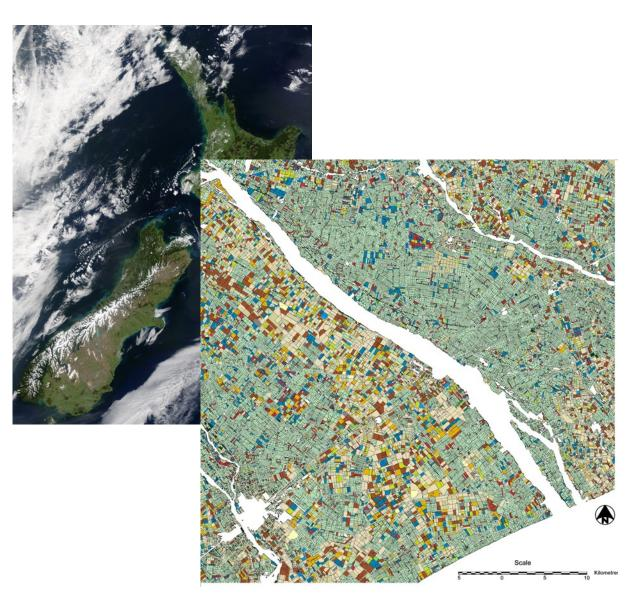
A basic introduction to remote sensing





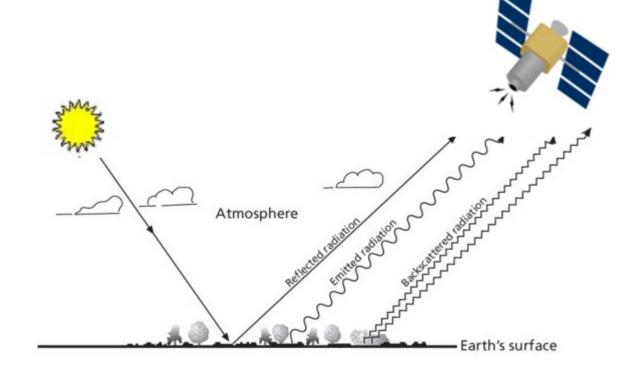
Remote sensing – a mature technology 🗘

- Definition
- Resolution
- Primary technologies and instrumentation
 - Key characteristics
 - Uses
- Platforms
 - Advantages / disadvantages
 - Limitations
- Analysis ready data preparation
- Analysis techniques
 - Manual
 - Physics / modelling
 - Data driven

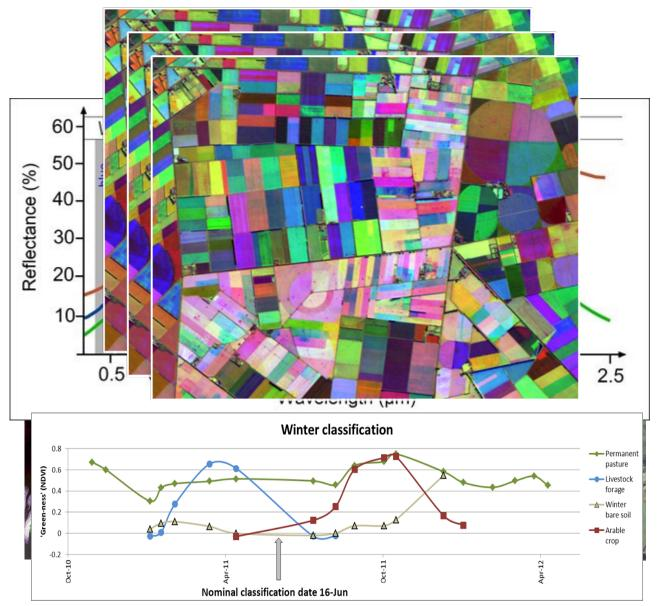


Remote sensing - acquiring information about ⁴ an object or surface without physical contact

The art, science and technology for detecting and interpreting emitted, or reflected energy.



Resolution – three key types

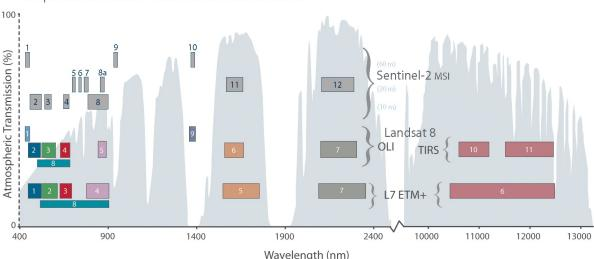


- Spatial resolution
 - How small an object is resolved
 - Match to applications objectives
- Spectral resolution
 - Number & placement of bands
 - Detail in spectral responses
- Temporal resolution
 - Avoid cloud
 - Capture short-lived phenomena
 - Phenology

Technologies - optical



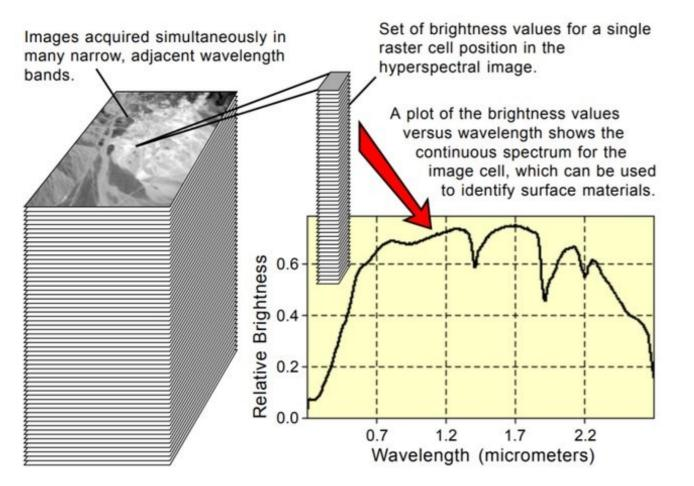
False colour – Richmond – 23 Feb 2017



Comparison of Landsat 7 and 8 bands with Sentinel-2

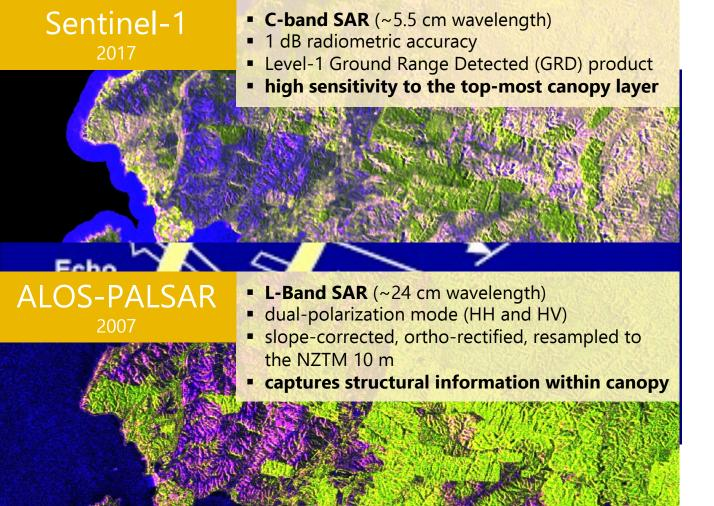
- Familiar "photographs"
- Multispectral
 - Surface colour
 - Vegetation leaf pigments
- High resolutions
- Used in majority of remote sensing applications
- Vegetation classification, change, health

Technologies - hyperspectral



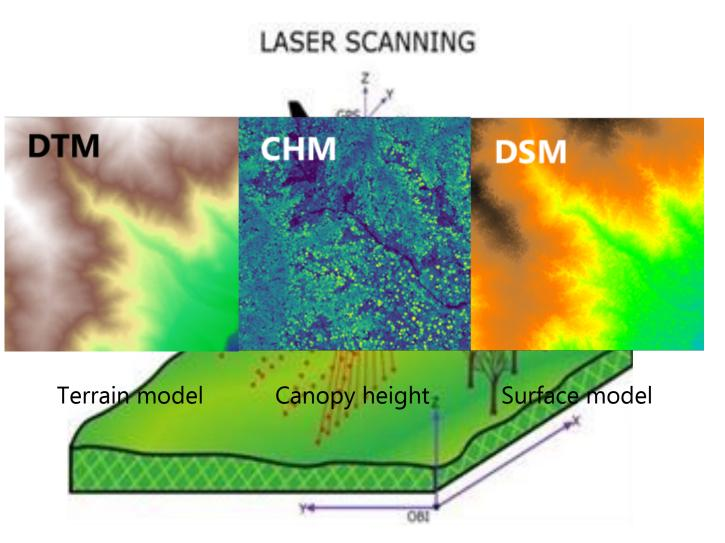
- Hundreds of very narrow spectral bands
- Full detail of spectrum
- Process as a spectral cube
- Spectral unmixing of pixels
- Spectral/spatial trade-off
- Uses in
 - Geology
 - Ecology / species differentiation
 - Plant health
 - Coastal waters

Technologies - radar (SAR)




- Active sensor
- Usually single frequency
- Polarised radiation transmit and receive
- Backscatter and it's polarisation influenced by;
 - Scatterer size (branch/leaf), shape, orientation
 - Target moisture
 - Surface roughness
- See through cloud (regular coverage)
- Uses in
 - Biomass measurement
 - Vegetation structure
 - Change
 - Geological processes (interferometry)
 - Sea ice
 - Ship detection
 - Oil spill

Technologies - LiDAR



- Active sensor (optical)
- Aircraft or drone
- Uses in
 - Terrain model generation
 - Surveying & construction
 - Hydrology (flood prediction)
 - Building footprints
 - Vegetation height/structure
 - Forestry
 - Archaeology
 - Image correction (DTM)

Platforms - Satellites



- Instruments
 - Optical multispectral
 - Radar (SAR)
 - Hyperspectral (limited/experimental)
 - Other passive (thermal & microwave)
- Advantages
 - Large regular coverage
 - Continuously deployed
 - Cheap(ish)
 - Well calibrated
 - Easier to standardise
- Disadvantages
 - Limited temporal (note constellations)
 - Limited spatial
 - Cloud (optical)

Platforms - Aircraft





- Instruments
 - Optical multispectral
 - Radar (SAR)
 - Hyperspectral
 - LIDAR
 - Other passive (Thermal, Aeromagnetic, Gamma)
- Advantages
 - High resolution
 - Tailored deployments
 - Experimental instrumentation
- Disadvantages
 - Flight planning
 - Weather expense of standby
 - Smaller coverage extent
 - Difficult to calibrate
 - Relatively expensive to process/standardise

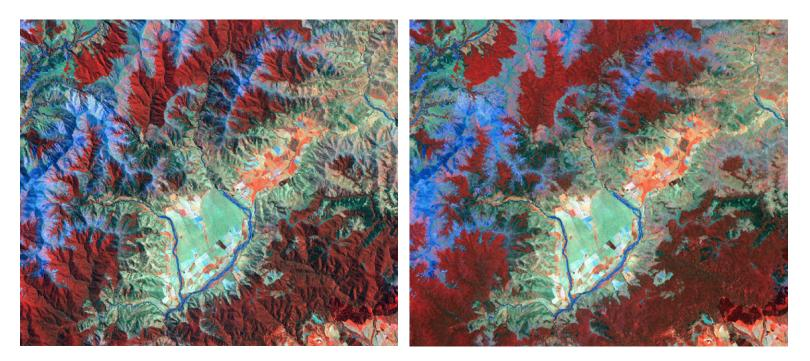
Platforms – UAV (drone)





- Instruments
 - Optical multispectral
 - Hyperspectral
 - Lidar
 - SAR
 - Other passive (Thermal, Aeromagnetic, Gamma)
- Advantages
 - Very high resolution
 - Tailored flexible deployments
 - Tailored instrumentation
 - Programmable flightpaths
 - Ground truth for lower resolution, wider study
- Disadvantages
 - Small coverage extent
 - Visual line of sight (so far)

Analysis ready data preparation




- Calibration
 - Instrument
 - Atmospheric
- Rectification
 - Terrain distortions
 - Projection to map grid
- Standardisation
 - Radiometric terrain effects
- Cleaning
 - Cloud identification
 - Other bad/corrupted data

Analysis techniques



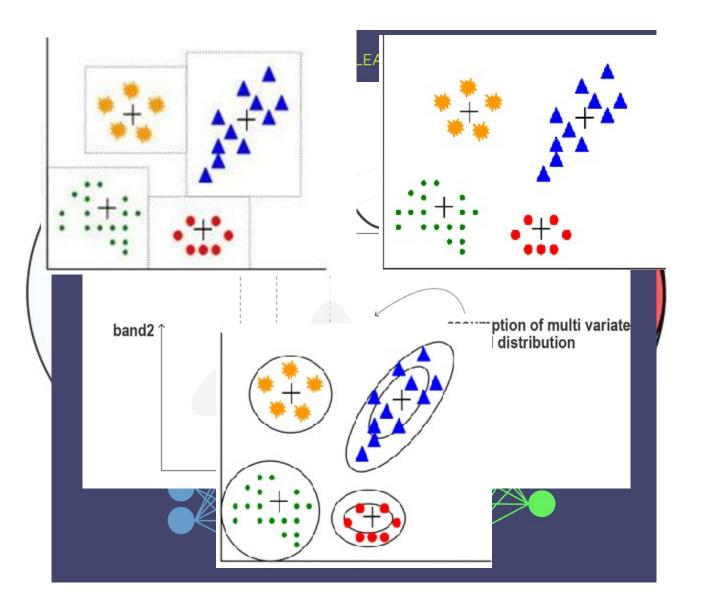
- Manual interpretation
 - Uses context, experience
 - Labour intensive
 - Overwhelmed by data
 - Difficult to visualise many bands or temporal steps

Analysis techniques



- Manual interpretation
- Physics based modelling
 - Surface temperature
 - Terrain/vegetation height (LiDAR)
 - Albedo
 - Wind speed

Analysis techniques



- Manual interpretation
- Physics based modelling
- Data driven techniques
 - Simplest to represent classes using limits, means, SD
 - Constrained models need less training data
 - Many more modern and sophisticated methods
 - Still have underlying limitations and reliance on adequate training data

Questions?

